# 53 DANIEL STREET

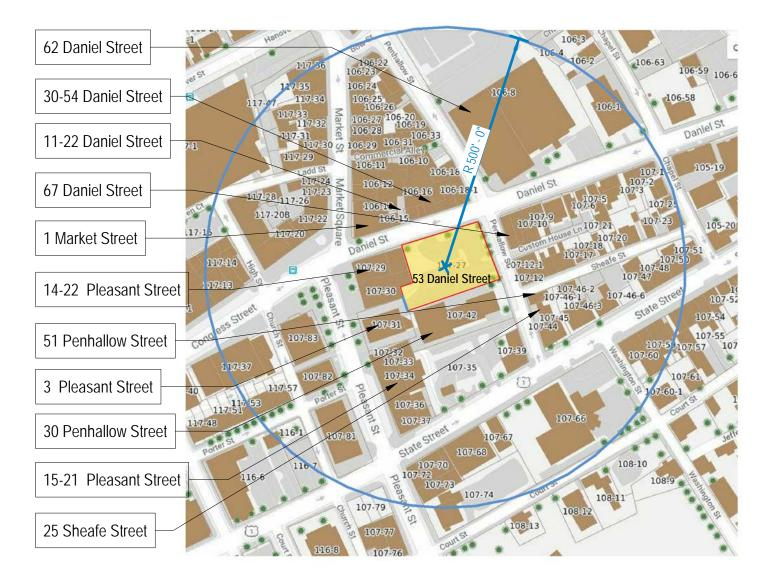
AT

# **BRICK MARKET**

HDC WORK SESSION 3 AUGUST 2019



DRAWING LIST - DANIEL STREET	
NO.	NAME
D1.1	COVER
D1.2	MAP, EXISTING CONDITIONS & OBJECTIVES
D1.5	PROPOSED SITE PLAN
D1.7	FIRST FLOOR PLAN
D1.8	ROOF PLAN
D1.9	ELEVATIONS
D1.10	ELEVATIONS
D1.11	SITE SECTIONS - DANIEL STREET
D1.12	SITE SECTIONS - PENHALLOW STREET
D1.13	STREET CROSS SECTIONS
D1.14	3D VIGNETTES - FRONT
D1.15	3D VIGNETTES - REAR
D1.16	VIGNETTES
D1.17	SITE DETAILS
D1.18	SITE MATERIALS







#### **OBJECTIVES**

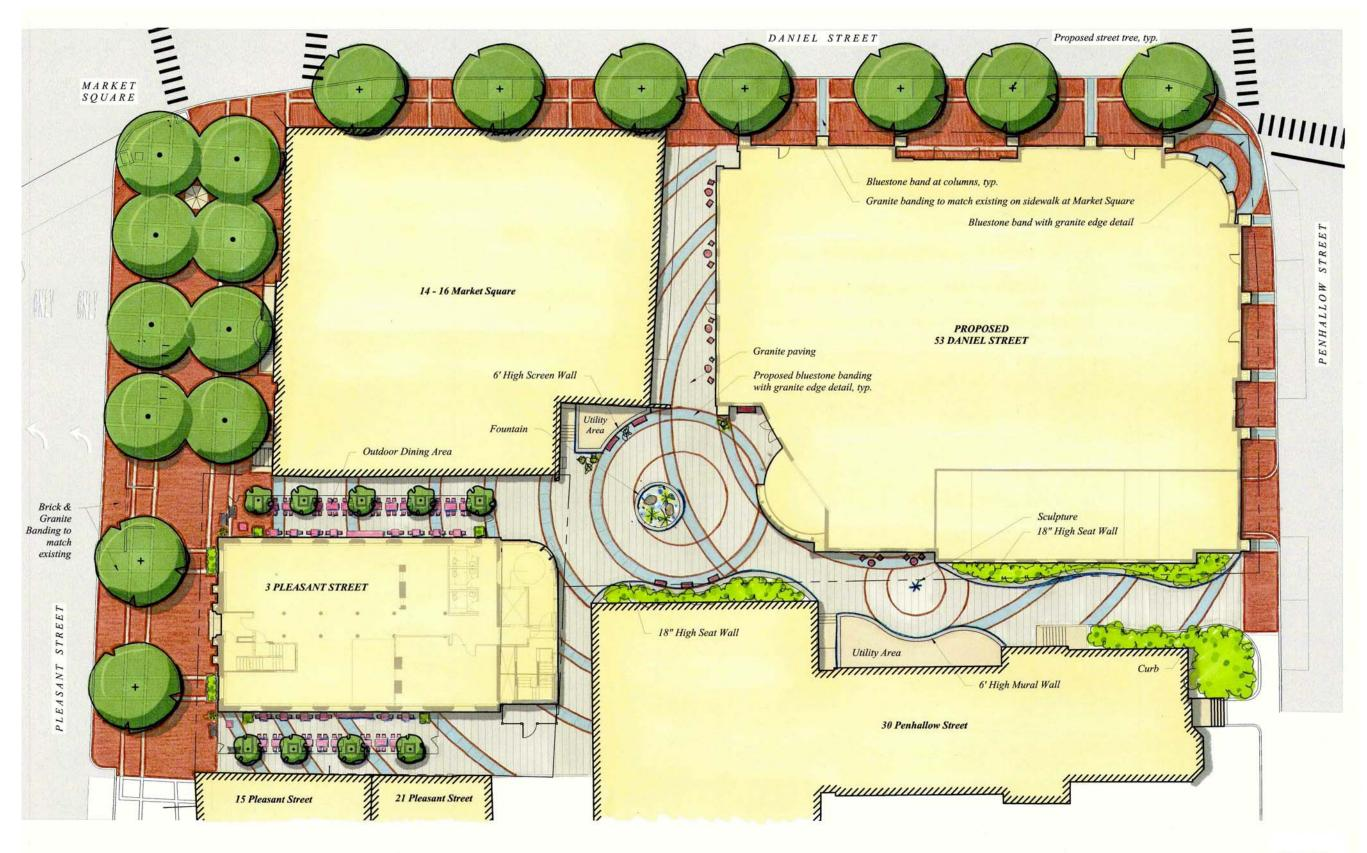
- Enliven and enhance pedestrian vibrancy & sense of place. Widened sidewalk plazas, outdoor dining, artist and musician spaces. *Master Plan 1.2; Zoning Ordinance 10.631.20 Purpose & Intent 1-6; 10.635.60 Review Factors 1-3; 10.635.70 Criteria 1-4.*
- Increased parking with two levels of on-site, underground parking. *Master Plan 4.3*
- Existing power lines relocated underground.
- Mixed use with street level public open market, and office space above. Master Plan 3.3.2; ZO Purpose & Intent 4-6
- Community accessible space with public courtyard pocket plaza, gardens and landscaped accessways.
- Connectivity pedestrian connections between Market Square and McIntyre Building. Master Plan 4.2
- Public art at street level outdoor spaces. Master Plan Goal 1.3
- High performance resilience, sustainability and energy conservation. *Master Plan 5.1-5, ZO Purpose & Intent 45-6; Review Factor 3, Criteria 4*
- Building design with authentic materials, true to both its context and its time. Preserves iconic views of North Church steeple. Complements & enhances its surroundings. *Master Plan 2.1, 2.2, Urban Core: "Blend old & new architecture, preserve but not mimic old construction". HDC Design Guidelines Commerial Dev. & Infill compatibility, visual connections with context; variety and vitality; "Present Day: contemporary design compatibile within context of neighboring sites".*

D1.2

MAP, EXISTING CONDITIONS & OBJECTIVES

BRICK MARKET HDC AUGUST 2019





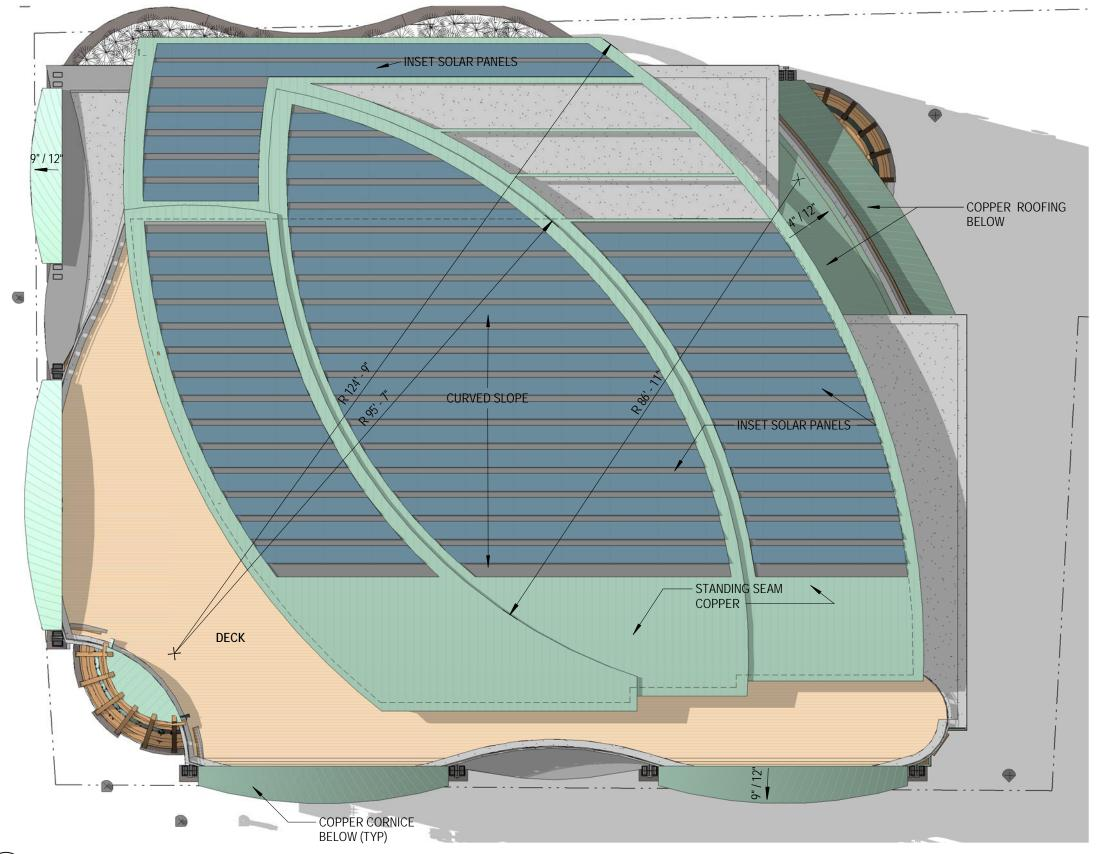
0 5 10 20 40



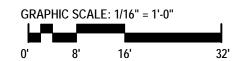
D1.5

### PROPOSED SITE PLAN

BRICK MARKET HDC AUGUST 2019







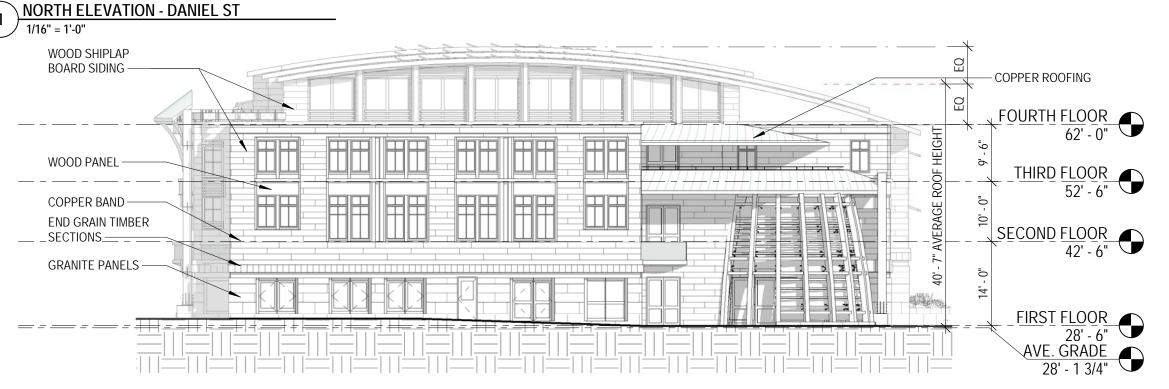
ROOF OVERALL PLAN
1/16" = 1'-0"

**ROOF PLAN** 

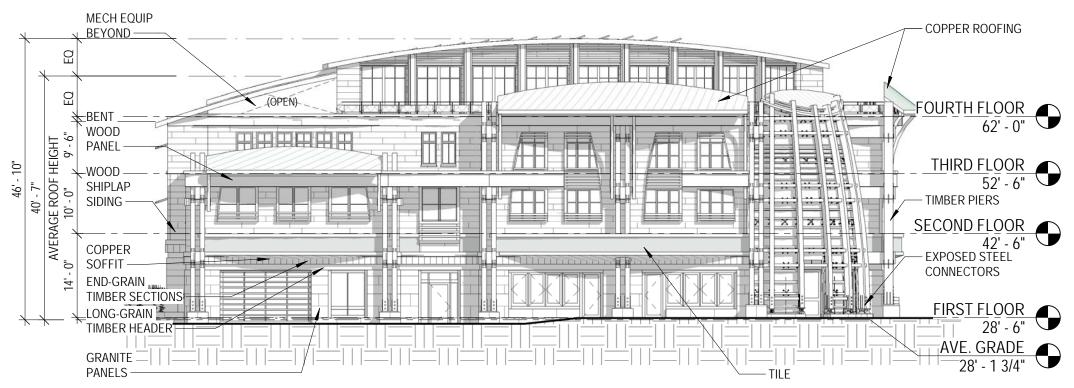
BRICK MARKET MASTER PLAN HDC AUGUST 2019



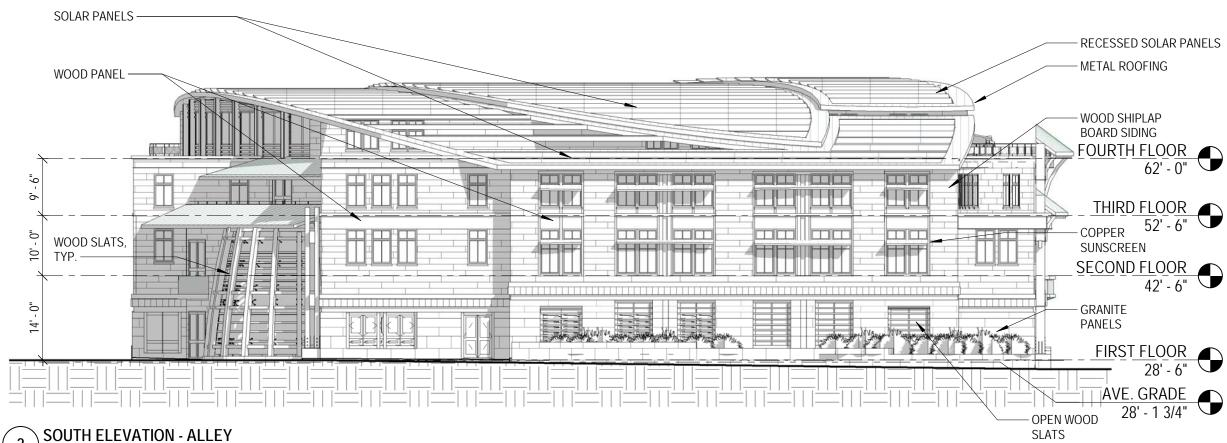




WEST ELEVATION - ALLEY
1/16" = 1'-0"



# 1 EAST ELEVATION - PENHALLOW STREET




2 SOUTH ELEVATION - ALLEY

D1.10

#### **ELEVATIONS**

BRICK MARKET MASTER PLAN HDC AUGUST 2019





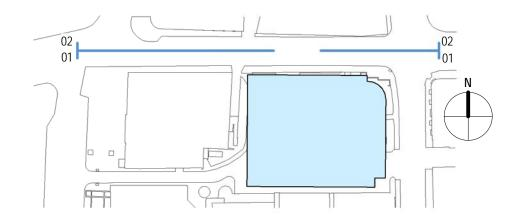
Street Section 01 - Daniel Street Looking South

1" = 30'-0"



Street Section 02 - Daniel Street Looking North


1" = 30'-0"





BRICK MARKET HDC AUGUST 2019

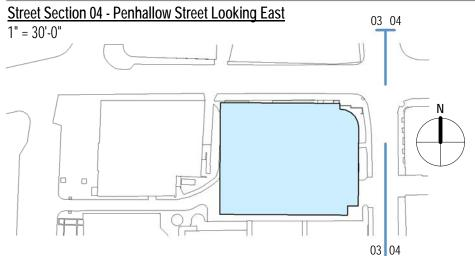




Street Section 03 - Penhallow Street Looking West

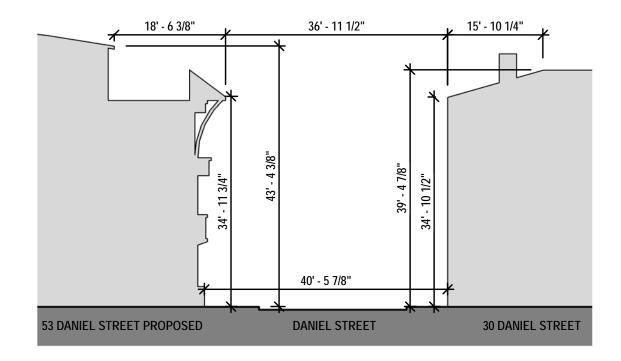
1" = 30'-0"



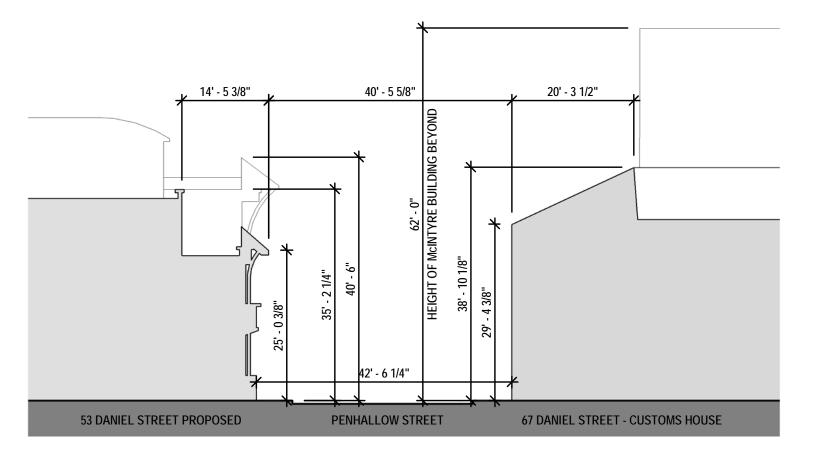




## SITE SECTIONS - PENHALLOW STREET



1 STREET CROSS SECTION - DANIEL STREET



STREET SECTION - PENHALLOW STREET

D1.13 STREET CROSS SECTIONS
BRICK MARKET

HDC Work Session 2 AUGUST 7, 2019

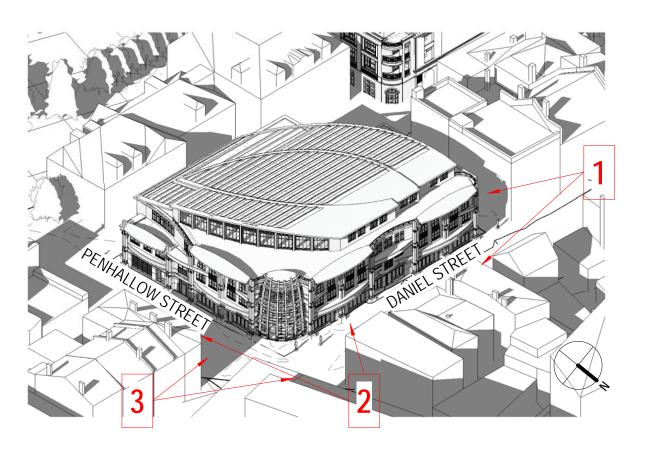




STREET VIEW 1



STREET VIEW 3



D1.14

## 3D VIGNETTES - FRONT

BRICK MARKET HDC AUGUST 2019 53 DANIEL STREET JS



STREET VIEW 1



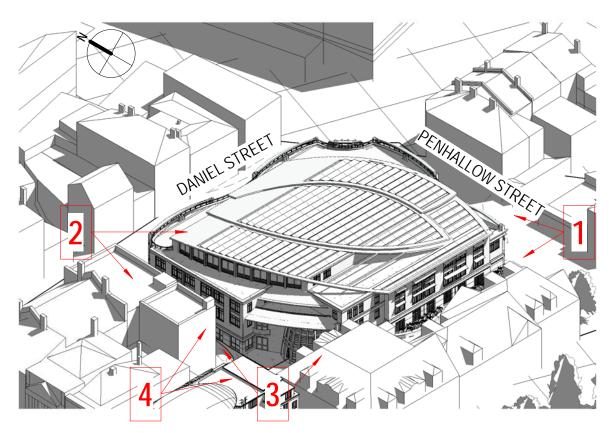
STREET VIEW 2



STREET VIEW 3



STREET VIEW 4




3D VIGNETTES - REAR

BRICK MARKET
HDC Work Session 2 AUGUST 7, 2019















CONNECTOR










WOOD SIDING

TIMBER BOLT CONNECTOR





GRANITE

TILE MOSAIC

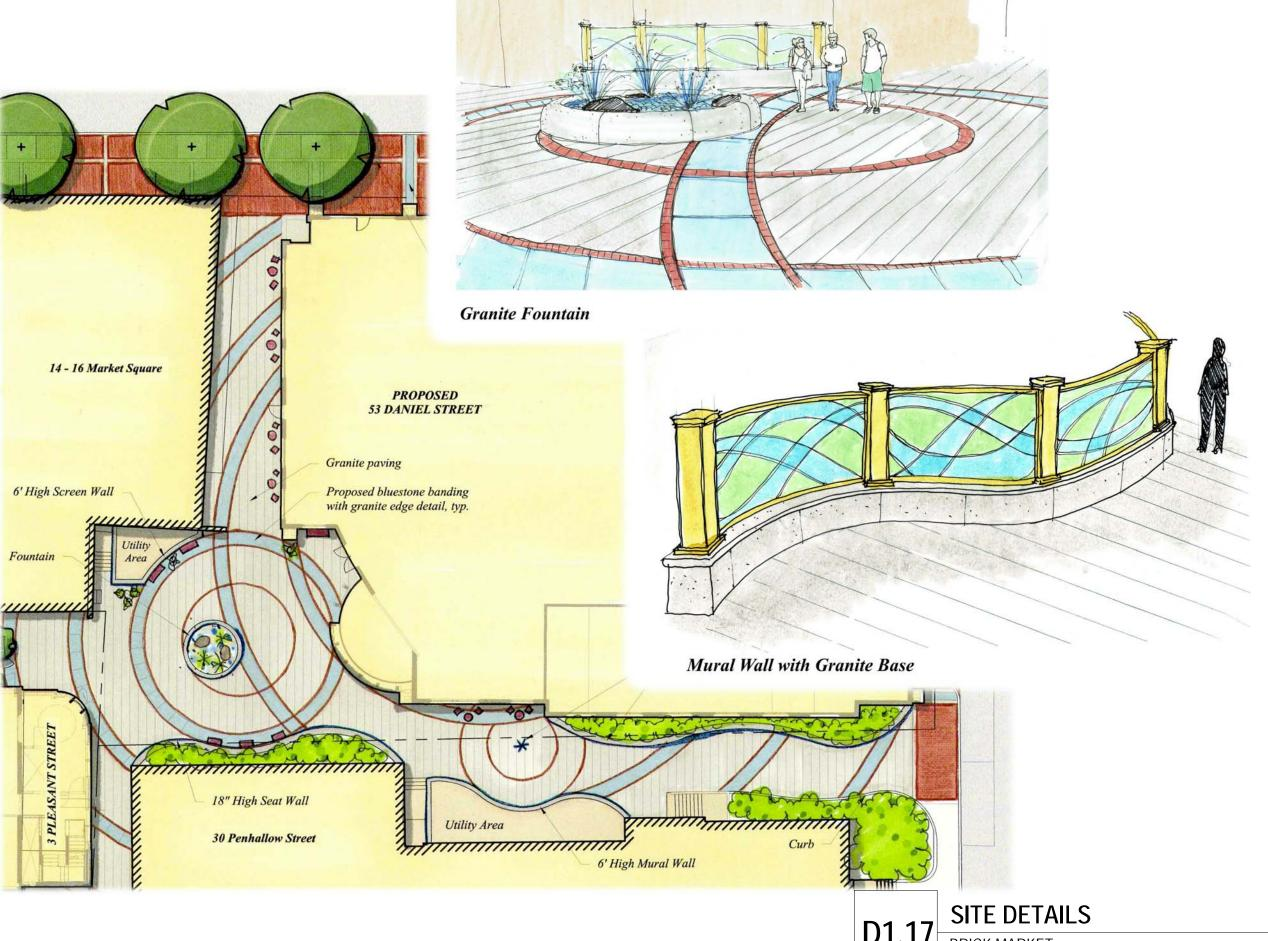
D1.16

## **VIGNETTES**

BRICK MARKET MASTER PLAN HDC AUGUST 2019








BRICK MARKET

HDC AUGUST 2019



























SITE MATERIALS

BRICK MARKET
HDC Work Session 2 AUGUST 7, 2019

